Where can you find the very best hikes, bikes, paddles, and outdoor adventures in the Finger Lakes?

gofingerlakes.org

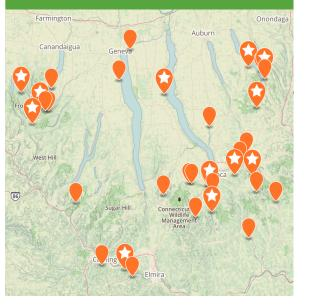
"Go Finger Lakes" is a mobile-ready web site with an interactive map showing over 650 miles of trails. It is a free public service of the Finger Lakes Land Trust promoting conservation and recreation.



GOFINGERLAKES

FLLT.ORG/MAP

Discover over 35 free nature preserves of the Finger Lakes Land Trust



WE NEED YOU!

Help us save more land and water by donating and volunteering



GIVE & JOIN FLLT.ORG/GIVE



VOLUNTEER FLLT.ORG/VOL



To conserve forever the lands and waters of the Finger Lakes region, ensuring scenic vistas, local foods, clean waters, and wild places for everyone.

The Finger Lakes Land Trust is a nonprofit conservation organization working across a 12-county region in Central New York. We have worked cooperatively with landowners and partners to permanently protect over 24,000 acres of treasured natural areas and scenic farmlands. The Land Trust owns and manages more than 35 conservation areas that are open to the public for quiet recreation. We hold over 145 easements on protected lands that remain in private ownership. FLLT is supported by members, and you can help us save more land.


FINGER LAKES LAND TRUST 202 East Court Street, Ithaca, NY 14850 fllt.org /facebook /instagram /twitter (607) 275-9487

VANRIPER CONSERVATION AREA

WHITLOCK NATURE PRESERVE


ROMULUS, NY

MAP & GUIDE



CONSERVED FOREVER OPEN TO ALL

FLLT.ORG/VANRIPER



Acreage: 81 acres

County: Seneca

Trails: 0.5 miles

VanRiper Conservation Area and Whitlock Nature Preserve play an important role in protecting and providing public access to natural, undeveloped shoreline – a rarity in the Finger Lakes region.

NATURAL HISTORY

On the west side of Cayuga Lake, these magnificent natural areas together comprise approximately 1,900 feet of peaceful lakeshore, woods, and gullies. Natural shoreline is the hallmark of the preserves. The narrow beach is made up of rounded stones, shaped by years of tumbling in the waves. The cobble beach hosts a variety of shrubs, overtopped by tall, intact forest all along the lakeshore, together providing fantastic habitat for a variety of birds.

HISTORY

Louisa Whitlock donated 13 acres to the Land Trust in 1998, creating the Whitlock Nature Preserve. In February 2011, the 68-acre VanRiper Conservation Area was established when the Land Trust acquired the adjacent parcel at a discounted price from Barry VanRiper and Sharon Moran.

ACTIVITIES

Hiking & Running **Cross-Country Skiing** Snowshoeing Birdwatching

DOGS

Keep your dog under control at all times

HOURS Open dawn to dusk all year

POLICIES See fllt.org/policies

LEARN MORE See fllt.org/vanriper for more

history, natural history, photos, and an interactive map.

